



#### **General notices**

#### **Get around**

To reach the stations of this geocache you have to enter coordinates into your GPS equipment. Depending on the device you may use one of two coordinate formats provided:

For your smartphone: N47.75343° E8.83479°

For Garmin eTrex GPS device: N47° 45.206' E8° 50.087'

You may use a map application (e.g. Google Maps) on your smartphone (on Android based smartphones enable "GPS" in the "Settings"; on iPhones enable "Settings > Privacy > Location Services" and select the setting "While Using the App" for your map app). You search for a station by entering the coordinates into the map app, e.g. for the first station "N47.75343 E8.83479" (it is not necessary to use the °) and search for this place: the map app will then show the station and your location so that you can find a way.

On the Garmin eTrex GPS device, you enter a coordinate as a "Waypoint" and then select the "Goto" button. The device will then show you the direction where to find the next station.

REMEMBER: Don't cross the railway lines - always use transfers like bridges or subways.

# **Rescue Code**

If you do not find the coordinates, use the following decoding on the hint given for a station:

FROM	Α	В	С	D	Ε	F	G	Ħ	) ;	J	K	*L-	М	Ν	0	P	Q	R	S	Т	U	٧	W	Х	Υ	Z
ТО	Ν	0	Р	Q	R	S	Т	U	٧	W	X	Υ	Ζ	Α	В	C	D	Ε	F	G	Н	_	J	Κ	L	М

Example: PNG translates with the table above to CAT

- P → C
- $N \rightarrow A$
- G → T

#### Your group should consist of someone


- responsible for coordinates and the use of the GPS
- responsible for safety (to make sure that no one is run over by a car when they look on digital devices and may not pay attention to the traffic, group uses traffic lights to cross streets and bridges to cross rivers.)
- responsible for filling in the solution words
- responsible for taking a picture of each station (not showing pupils' faces)
- responsible for representing the group as a speaker at the final place and tell about your findings

(Watermark used: ©Andy Paciorek)

#### **Peaseblossom**

Have a look around Singen by searching all the locations given below and find the mysteries of these places. Take some pictures of these places for your fairy friends to share on eTwinning

This is not about being the first and fastest, but to find the Singen secrets by carefully looking around.



(Location hint: FXNGRECNEX)

Question 1: Who likes to come to this place?

- a) Hedgehogs > I
- b) Skateboarders → You
- c) Fairies → We

Question 2: What fortress can you see up the hill?

- a) Camelot → mended
- b) Minas Tirith → offended
- c) Hohentwiel → spotted

Fill in the resulting words for your solutions to these questions to (1) and (2)

# Station 2 Coordinates: N47.76137° E8.82957° (N47° 45.682' E8° 49.774')

(Location hint: TBYQRARNRCSRY)

Question 3: What is the colour of the apples?

- a) patina → snakes
- b) red → Demetrius
- c) yellow → jugglers

Question 4: How many apples are on the ground?

- a) Eleven → with
- b) Ten → about
- c) Twelve → in

# Station 3 Coordinates: N47.76161° E8.82875° (N47° 45.697' E8° 49.725')

(Location hint: FPURSSRYOEHRPXR)

Question 5: What's the name of the bridge?

- a) Navid Kermani Brücke -> once
- b) Scheffelbrücke → double
- c) Rafik Schami Brücke → man

Question 6: During the time of hyperinflation in the Weimar Republic the bridge was built. Of how many cyphers does the sum consist?

- a) Sixteen → tongue
- b) Hundred → scalp
- c) thirty → visions

Fill in the resulting words for your solutions to these questions to (5) and (6)

# Station 4 Coordinates: N47.76085° E8.83434° (N47° 45.651' E8° 50.060')

(Location hint: ANEERAOEHAARA)

Question 7: How many statues are there?

- a) seven → thorny
- b) five → sweet
- c) twelve → yielding

Question 8: How many birds can you see?

- a) Five → Bottom
- b) Two → hedgehogs
- c) Three → hands

# Station 5 Coordinates: N47.76096° E8.83916° (N47° 45.658' E8° 50.350')

(Location hint: UNHFREOEHAARA)

Question 9: What body part can you climb on?

- a) Heart → rest
- b) Ear → be
- c) Eye → sleep

Question 10: How many seats are right around the ear?

- a) Six → seen
- b) Two → showed
- c) Four → called

Fill in the resulting words for your solutions to these questions to (9) and (10)

Meeting place of the fairies: N47.75555° E8.83702° (N47° 45.333' E8° 50.221')

(Location hint: JRUEQVAFRY)


Task:

- Join with your other fairies and talk to them to find out which place you should visit in the future
- Combine all your text fragments to create a secret fairy song you should sing in the following sequence:
  - 1. Peaseblossom
  - 2. Cobweb
  - 3. Puck
  - 4. Moth
  - 5. Mustardseed
  - 6. Puck

#### Cobweb

Have a look around Singen by searching all the locations given below and find the mysteries of these places. Take some pictures of these places for your fairy friends to share on eTwinning

This is not about being the first and fastest, but to find the Singen secrets by carefully looking around.



(Location hint: FXNGRCNEX)

Question 1: What colour is the waggon?

- a) Pink → Girdle
- b) Green → Newts
- c) Yellow → Earth

Question 2: What is the shape of the big stone?

- a) Egg-shaped → blind-worms
- b) Cubic → eye-lids
- c) Cylindrical → love-juice

Fill in the resulting words for your solutions to these questions to (1) and (2)

Station 2 Coordinates: N47.76161° E8.82875° (N47° 45.697' E8° 49.725')

(Location hint: FPURSSRYOEHRPXR)

Question 3: In which currency was the bridge paid?

- a) Mark → do no
- b) Euro → see no
- c) Swiss franc → no more

Question 4: In which year was the bridge built?

- a) In nineteen hundred and twenty three > wrong
- b) Last year → counterfeit
- c) In seventeen hundred and ten → quicker

# Station 3 Coordinates: N47.76137° E8.82957° (N47° 45.682' E8° 49.774')

(Location hint: TBYQRARNRCSRY)

Question 5: How many golden apples are in the surrounding trees?

- a) Eleven → run
- b) Three → come
- c) One → crush

Question 6: What is the last name of the artist?

- a) Kabakov → not
- b) Kaba → no
- c) Kabovka → all

Fill in the resulting words for your solutions to these questions to (5) and (6)

### Station 4 Coordinates: N47.75922° E8.83736° (N47° 45.553' E8° 50.242')

(Location hint: CNENQVRFONHZ)

Question 7: What animals are depicted?

- a) Rats → near
- b) Birds → here
- c) Dolphins → there

Question 8: What object symbolizes the snake?

- a) The cable for the internet -> our
- b) Nature → thy
- c) The tree > my

# Station 5 Coordinates: N47.76096° E8.83916° (N47° 45.658' E8° 50.350')

(Location hint: UNHFREOEHAARA)

Question 9: What is the colour of the phone booth?

- a) Magenta → fairy
- b) Yellow → shadows
- c) Green → nymph

Question 10: How many metal blades of grass can you see?

- a) Two → lion
- b) Three → queen
- c) Ten → bear

Fill in the resulting words for your solutions to these questions to (9) and (10)

Meeting place of the fairies: N47.75555° E8.83702° (N47° 45.333' E8° 50.221')

(Location hint: JRUEQVAFRY)


Task:

- Join with your other fairies and talk to them to find out which place you should visit in the future
- Combine all your text fragments to create a secret fairy song you should sing in the following sequence:
  - 1. Peaseblossom
  - 2. Cobweb
  - 3. Puck
  - 4. Moth
  - 5. Mustardseed
  - 6. Puck

#### **Puck**

Have a look around Singen by searching all the locations given below and find the mysteries of these places. Take some pictures of these places for your fairy friends to share on eTwinning

This is not about being the first and fastest, but to find the Singen secrets by carefully looking around.



(Location hint: FXNGRCNEX)

Question 1: Which school is opposite this place?

- a) Hegau Gymnasium → Titania
- b) Hogwarts → liquor
- c) Friedrich-Wöhler Gymnasium → melody

Question 2: What kind of sports can you play on the sports field across the street?

- a) soccer → sing
- b) ice hockey → torment
- c) basketball → sleeps

Fill in the resulting words for your solutions to these questions to (1) and (2)

Station 2 Coordinates: N47.76096° E8.83916° (N47° 45.658' E8° 50.350')

(Location hint: UNHFREOEHAARA)

Question 3: With the phone booth (at the Heikorn building) in the back, what can you see opposite the street when you look between the left and middle blades of grass?

- a) The tower of the Herz Jesu church → sweet
- b) Tulips → hateful
- c) School → disdainful

Question 4: What can you do on the metal blade of grass?

- a) Swing → Iullaby
- b) Bounce → herb
- c) Climb → injury

Station 3 Coordinates: N47.75922° E8.83736° (N47° 45.553' E8° 50.242')

(Location hint: CNENQVRFONHZ)

Question 5: What does one of the women hold in her hands?

- a) An apple Iulla
- b) A cup of coffee lalla
- c) An iPad lallu

Question 6: What is the figure on the top doing?

- a) Looking into the sky → harm
- b) Shooting an arrow → Never harm
- c) Nothing → charm

Fill in the resulting words for your solutions to these questions to (5) and (6)

Station 4 Coordinates: N47.76085° E8.83434° (N47° 45.651' E8° 50.060')

(Location hint: ANEERAOEHAARA)

Question 7: How many eggs can you find?

- a) Twelve → nor spell
- b) Eleven → rehearse
- c) None → sit down

Question 8: How many eggs spout water?

- a) Three → nor charm
- b) Five → no more yielding
- c) Twelve → nor I

Station 5 Coordinates: N47.76161° E8.82875° (N47° 45.697' E8° 49.725')

(Location hint: FPURSSRYOEHRPXR)

Question 9: What sign can you see on the bridge?

- a) A traffic sign → sweet queen
- b) Coat of arms → lovely lady
- c) Warning sign → king of shadows

Question 10: What animal is depicted on the coat of arms?

- a) Bear → goodnight
- b) Wolpertinger → o spite
- c) mouse → good Robin

Fill in the resulting words for your solutions to these questions to (9) and (10)

Meeting place of the fairies: N47.75555° E8.83702° (N47° 45.333' E8° 50.221')

(Location hint: JRUEQVAFRY)


Task:

- Join with your other fairies and talk to them to find out which place you should visit in the future
- Combine all your text fragments to create a secret fairy song you should sing in the following sequence:
  - 1. Peaseblossom
  - 2. Cobweb
  - 3. Puck
  - 4. Moth
  - 5. Mustardseed
  - 6. Puck

#### Moth

Have a look around Singen by searching all the locations given below and find the mysteries of these places. Take some pictures of these places for your fairy friends to share on eTwinning

This is not about being the first and fastest, but to find the Singen secrets by carefully looking around.



(Location hint: FXNGRCNEX)

Question 1: What does the number 25 on the waggon stand for?

- a) Years → sleeping
- b) People → swaggering
- c) Speed per hour → Weaving

Question 2: What can you find in the middle of the skater park?

- a) Skater memorial → fray
- b) Meadow → spiders
- c) Skateboard → canker-blossom

Fill in the resulting words for your solutions to these questions to (1) and (2)

Station 2 Coordinates: N47.75922° E8.83736° (N47° 45.553' E8° 50.242')

(Location hint: CNENQVRFONHZ)

Question 3: What does the figure on the top stand on?

- a) Globe → come
- b) Floor → bless
- c) Car → swear

Question 4: What does one of the figures, the boss of Lidl, vomit?

- a) Breakfast → thee
- b) Money → not
- c) Flowers → art

# Station 3 Coordinates: N47.76085° E8.83434° (N47° 45.651' E8° 50.060')

(Location hint: ANEERAOEHAARA)

Question 5: How many fountains can you see?

- a) Two → how
- b) Five → here
- c) Eight → with

Question 6: How many female statues are parts of the artwork?

- a) Two → but
- b) Three → hence
- c) Six → while

Fill in the resulting words for your solutions to these questions to (5) and (6)

#### Station 4 Coordinates: N47.76161° E8.82875° (N47° 45.697' E8° 49.725')

(Location hint: FPURSSRYOEHRPXR)

Question 7: How many colours are used in the coat of arms depicted on the bridge?

- a) four → you
- b) five → thee
- c) three → thou

Question 8: What are the colours of the bear?

- a) Black and red → long-legg d
- b) Blue and red → canker-blossom
- c) Yellow and red → ey-lids

Station 5 Coordinates: N47.76137° E8.82957° (N47° 45.682' E8° 49.774')

(Location hint: TBYQRARNRCSRY)

Question 9: How many men are in the trees?

- a) Two → mistress
- b) Eleven → cradle of the fairies
- c) Three → spinners

Question 10: What do the men in the trees do?

- a) Throw apples → hence
- b) Build a rainbow → hither
- c) catch birds → methinks

Fill in the resulting words for your solutions to these questions to (9) and (10)

Meeting place of the fairies: N47.75555° E8.83702° (N47° 45.333' E8° 50.221')

(Location hint: JRUEQVAFRY)


Task:

- Join with your other fairies and talk to them to find out which place you should visit in the future
- Combine all your text fragments to create a secret fairy song you should sing in the following sequence:
  - 1. Peaseblossom
  - 2. Cobweb
  - 3. Puck
  - 4. Moth
  - 5. Mustardseed
  - 6. Puck

#### Mustardseed

Have a look around Singen by searching all the locations given below and find the mysteries of these places. Take some pictures of these places for your fairy friends to share on eTwinning

This is not about being the first and fastest, but to find the Singen secrets by carefully looking around.



(Location hint: FXNGRCNEX)

Question 1: Which town name can you find in the skater park?

- a) Singen → Herb
- b) Konstanz → Beetles
- c) Zürich → Puck

Question 2: How many steps does the stair have?

- a) Two → mortal
- b) Three → black
- c) Four → gentle

Fill in the resulting words for your solutions to these questions to (1) and (2)

#### Station 2 Coordinates: N47.75922° E8.83736° (N47° 45.553' E8° 50.242')

(Location hint: CNENQVRFONHZ)

Question 3: Which of the figures wears headphones?

- a) Merkel → angel
- b) Obama → approach
- c) Putin → cradle

Question 4: What kind of animal mask does one of the figures wear?

- a) Bear → not
- b) Wolf → streak
- c) Bird → chide

# Station 3 Coordinates: N47.76055° E8.83949° (N47° 45.633' E8° 50.369')

(Location hint: UNHFREOEHAARA)

Question 5: Looking from the fountain to the train station (DB) what big sign can you see?

- a) Vegemite → round
- b) Maggi → near
- c) Knorr → about

Question 6: What does the stele of the fountain stand for? (If you like, you can have a look at the plaque at the Heikorn building.)

- a) Encounter → worm
- b) Future → flower
- c) Technology → live creature

Fill in the resulting words for your solutions to these questions to (5) and (6)

### Station 4 Coordinates: N47.76085° E8.83434° (N47° 45.651' E8° 50.060')

(Location hint: ANEERAOEHAARA)

Question 7: Each "Narrenverein" has a symbol. How many symbols are there?

- a) Fourteen > nor
- b) Five → or
- c) Thirteen → but

Question 8: Which colour is the heart of one of the sculptures?

- a) Red → bull
- b) Blue → wolf
- c) White → snail

Station 5 Coordinates: N47.76137° E8.82957° (N47° 45.682' E8° 49.774')

(Location hint: TBYQRARNRCSRY)

Question 9: When was this piece of art installed?

- a) One year ago → see nor
- b) In the year two thousand → do no
- c) in the year two thousand and three -> doth owe

Question 10: What is the title of this artwork?

- a) Golden Apples → offence
- b) Apples in Singen → rehearsal
- c) Silver and Gold → waking

Fill in the resulting words for your solutions to these questions to (9) and (10)

Meeting place of the fairies: N47.75555° E8.83702° (N47° 45.333' E8° 50.221')

(Location hint: JRUEQVAFRY)

Task:

- Join with your other fairies and talk to them to find out which place you should visit in the future
- Combine all your text fragments to create a secret fairy song you should sing in the following sequence:
  - 1. Peaseblossom
  - 2. Cobweb
  - 3. Puck
  - 4. Moth
  - 5. Mustardseed
  - 6. Puck